## **EXECUTIVE SUMMARY**

(English & Hindi)

#### FOR

SOAPSTONE MINING PROJECT

LOCATED AT
VILLAGE – DYALI KUROLI, TEHSIL - DUGNAKURI & DISTRICT – BAGESHWAR,
UTTRAKHAND.

LEASE AREA: 4.195 Hectare.
PROPOSED PRODUCTION CAPACITY: 19000 TPA

## **PROJECT PROPONENT DETAILS:**

M/s JAI MATA DI MINES
VILLAGE – DYALI KUROLI, TEHSIL – DUGNAKURI, DISTRICT – BAGESHWAR
(UTTRAKHAND)

## PREPARED BY:

COGNIZANCE RESEARCH INDIA PRIVATE LTD

(Accredited by QCI/NABET)

Corporate Office: GT-20, Sector – 117, Noida – 201301

Email id: cripl.info@gmail.com Website: www.cognizanceindia.com



#### **EXECUTIVE SUMMARY**

#### PURPOSE OF THE REPORT

Environmental Impact Assessment (EIA) is a decision making tool, in the hands of the Authorities which brings forth the factual position about a project that enables them in arriving at an appropriate conclusion for the proposed projects, to retain them if environmentally sound, and reject if found having deleterious overall impact. EIA identifies the extent of the environmental, social and economic impacts of a project prior to decision-making. EIA systematically examines both beneficial and adverse impacts of the proposed project over and above the prevailing conditions of environmental parameters and ensure that these impacts are taken into account during the project designing stage itself and the values of the combined impacts are never allowed to exceed and remain within the statutory norms. This process has been envisioned and set in motion by the Ministry of Environment and Forests for sustainable development and the final decision is arrived at only, when those to whom it matters are made known of the salient features of the project being envisaged close to them and their opinion has been sought in a widely advertised Public Hearing Event under the chairmanship of the district authorities so that public could also express their opinion free, without favour and fear. Environmental Impact Assessment report is prepared to comply with the Terms of Reference (TOR) received from SEIAA, Uttarakhand, under EIA Notification of the MoEF dated 19-8-2006, and its subsequent amendments and EIA Guidance Manual for Mining of Minerals of MoEF, Govt. of India, for seeking environmental clearance for mining of soapstone in the applied mining lease area measuring 4.195 ha. The proposed project falls under Category "B2" as per EIA Notification 2006 its amendment 2009, 2011, 2012 & 2016 of the Ministry of Environment and Forests, New Delhi but due to NGT recent order it falls under B1 Category.

#### IDENTIFICATION OF PROJECT & PROJECT PROPONENT

The proposed project of M/s Jai Mata Di Mines is for soapstone which covers an area of 4.195 ha near Village – Dayali Kuroli, Tehsil-Dugnakuri, District- Bageshwar, State-Uttarakhand. LOI has been granted in favour of M/s Jai Mata Di Mines vide Letter No. 163/VII-1/2018/01 Soapstone/16 dated 16.03.2018, attached as Annexure I.

Soapstone finds its uses in all aspects of life and commercial business. Soapstone has wide applications across various industries. Some uses for soapstone or talc are paper, textile, cosmetics, paint, ceramics, detergents, animal feed, insecticide, plastics and various drying powder. Soapstone, also known as Talc or Talcum Powder, is a mineral that is naturally found in nature. The chemical name for Talc or Talcum Powder is hydrated magnesium silicate. The



Village – Dayali Kuroli, Tehsil-Dugnakuri & District-Bageshwar

**EXECUTIVE SUMMARY** 

region Uttarakhand accounts for 29% of India's soapstone production.

The highest production is 19000 Tonnes/ Annum.

S.No.	Year	Production	
		(Tonnes)	
1.	I Year	17000	
2.	II Year	19000	
3.	III Year	19000	
4.	IV Year	18000	
5.	V Year	18000	
	Total	91000	

The proposed mining project has been categorized as Category B2 project.

#### **Proponent & Address**

M/s Jai Mata Di Mines

Village – Dayali Kuroli,

Tehsil- Dugnakuri, Distt. Bageshwar, Uttarakhand.

## BRIEF DESCRIPTION OF NATURE, SIZE AND LOCATION OF THE PROJECT

Brief details of the project are described in the Table below:

#### **Details of the Project**

S. No.	Particulars	Description	
A	Mining Lease & Location Det	oile	
	C		
1.	Name of the Project	M/s Jai Mata Di Mines	
		Soapstone Mine Project	
2.	Location		
a.	Village	Dayali Kuroli	
b.	Tehsil	Dugnakuri	
c.	District	Bageshwar	
d.	State	Uttarakhand	
3.	Lease Area Coordinate	<b>Latitude</b> : 29° 54' 11.09" to 29° 54' 15.70" N	
		<b>Longitude</b> : 79° 58' 16.74" to 79° 58' 28.23" E	
4.	Lease Period of Mine	25 Years	
5.	Cost of the project	Rs. 38 Lac	
6.	Man Power Requirement	21 Nos.	
7.	Water Requirement & Source	3.76 KLD approx. for Drinking & Dust	



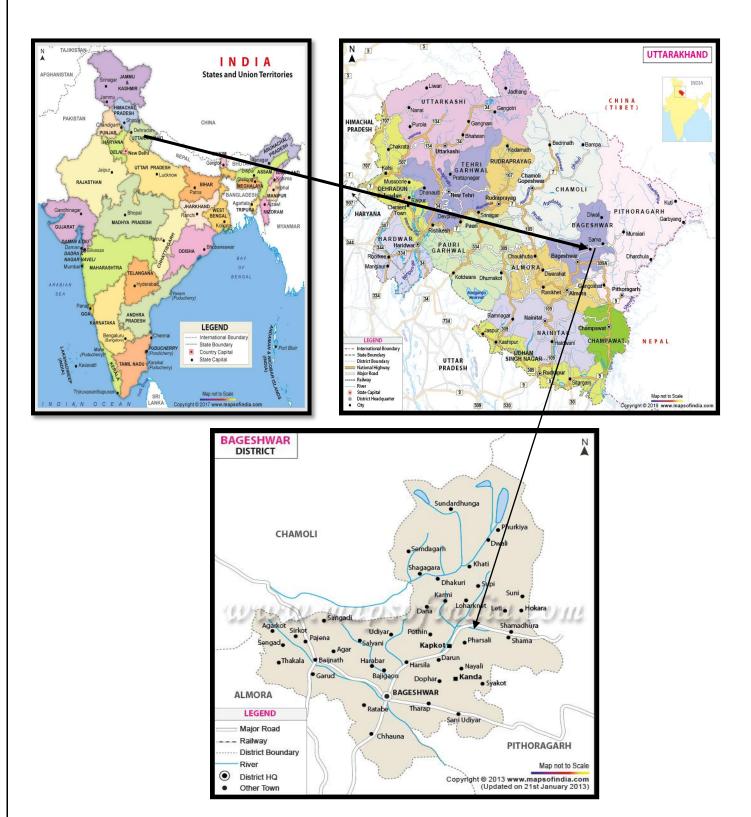
#### SOAPSTONE MINE (Area-4.982Ha.) Shri Govind Singh Bhauriyal

## Village – Dayali Kuroli, Tehsil-Dugnakuri & District-Bageshwar

#### **EXECUTIVE SUMMARY**

		Suppression / Plantation
		&
		Source: Nearby villages & natural springs.
В	<b>Environmental Settings</b>	
8.	Elevation(RL)	Highest & lowest levels found in the area are of RL
		1868.6m and 1775.8m RL respectively.
9.	Nearest National Highway	SH- 37: Balighat-Dharmagarh road; 1 Km SW
	/State Highway	
10.	Nearest Railway Station	Kathgodam; 82 Km SW (Aerial)
11.	Nearest Airport	Pantnagar; 109 Km SW (Aerial)
12.	Ecological Sensitive	Zim Corbett National Park; 97 km SW(Aerial)
	Areas(Wildlife Sanctuaries)	
13.	Reserved/Projected Forests	Zim Corbett National Park; 97 km SW(Aerial)
14.	Nearest Town/City	Village: Kuroli– 1.0 Km
		Town: Bageshwar – 45 Km
15.	Nearest River	Saryu River – 8.90 Km NNW
16.	Seismic Zone	Zone – V

#### **EXECUTIVE SUMMARY**









# 10 KM Study area STATUS OF REGULATORY CLEARANCES OF THE PROJECT

The Mining plan has been approved by DGMU vide Letter No. 1248Mukhya Khanij/M.PLAN.-135/BHU.KHANI.E/2018-19 dated 29.08.2018.

There is no National Park, Wildlife Sanctuary & National Monument, within core zone or 10 km radius of the ML area.

There is no legal issue against the project in the court of law.

#### MINE DEVELOPMENT AND PRODUCTION

The mining will be done semi-mechanized way in open cast method in quite a systematic manner by forming 6m high benches. However, there may be minor variation in the width and-height which the lessee will keep on mending. The top soil and interburden to be scrapped with the help of JCB machine, dozer, shovels, pickaxe, spade & crowbar and will be stacked separately in dump yard located near the working pit. The developmental working will be done by construction of road/track to different working benches, removal of top soil and interburden. The soil will be filled into the bags, loaded on mules and unload into stockyard.



**EXECUTIVE SUMMARY** 

#### **Method of Mining**

The mining will be carried out in three pits and will be open cast semi —mechanized method in quite a systematic mariner by forming 3m height and 3m width benches. The face slope of benches shall be  $60^{\circ} - 65^{\circ}$  with  $45^{\circ}$  overall pit slope. Average thickness of soil has been considered as 0.7m to 1.2m & it shall be stacked separately. All operations of mining will be carried by using JCB as well as conventional manual means using crowbars, spades and chisel etc as well as by using excavator. The production has been proposed in quarry of the ML area. No deep hole drilling and blasting is proposed.

#### IMPACT ON LAND USE & RECLAMATION OF MINED OUT AREAS

Opencast mining activities may alter the landscape of the lease area and also cause some disturbance to the surface features of the surrounding areas. Mining will be done after leaving 7.5 m safety barrier.

Plantation will be developed in consultation with district administration/ local authority, wherever feasible.

#### Proposal for reclamation of land affected by mining activities:

The mining will commence from the higher levels and will advance towards lower levels. Intermittent backfilling will commence from the higher levels and subsequently advance towards the lower elevation so that terraced agriculture fields would undertake in such a manner that original land use will be restored i.e. before the onset of monsoon will be handed over to cultivators for cultivation. The final backfilling will be started once the ultimate benches are formed and pit reaches the optimum economic depth. All recovery of the mineral will be of the saleable grade.

Plantation will be raised in 7.5m barrier zone along the boundaries of the mining lease area by planting the native species around ML area, backfilled and reclaimed area, around water body, roads etc. in consultation with the local DFO/Agriculture department.

#### LAND USE PATTERN

Presently (pre-mining), the land covered under the mine lease area is non-forest land.



#### BASELINE ENVIRONMENTAL STATUS

#### **Soil Quality**

Five soil samples were collected in and around the mine lease area to assess the present soil quality of the region. Physical characteristics of soil were characterized through specific parameters viz bulk density, porosity, water holding capacity, pH, electrical conductivity and texture. Soil pH plays an important role in the availability of nutrients. Soil microbial activity as well as solubility of metal ions is also dependent on pH. In the study area, variations in the pH of the soil were found to be slightly basic (7.42 to 7.69). Electrical conductivity (EC) is a measure of the soluble salts and ionic activity in the soil. In the collected soil samples the conductivity ranged from 268-431 µmhos/cm.

The soils with low bulk density have favorable physical condition where as those with high bulk density exhibit poor physical conditions for agriculture crops.

Based on the results, it is evident that the soils are not contaminated by any polluting sources.

#### Meteorology

Meteorological data at the site was monitored during 1st March 2019 to 31th May 2019 representing winter season.

#### **Ambient Air Quality**

Ambient Air Quality Monitoring (AAQM) has been carried out at five locations during premonsoon season from March to May 2019. The minimum and maximum level of PM10 recorded within the study area was in the range of 41.7.1  $\mu$ g/m3 to 62.8  $\mu$ g/m3 with the 98th percentile ranging between 58.2  $\mu$ g/m3 to 61.4  $\mu$ g/m3. The minimum and maximum level of PM2.5 recorded within the study area was in the range of 16.2  $\mu$ g/m3 to 28.2  $\mu$ g/m3 with the 98th percentile ranging between 23.2  $\mu$ g/m3 to 27.7  $\mu$ g/m3. The minimum and maximum concentration of SO2 recorded within the study area was 5.5 to 8.4  $\mu$ g/m3 with the 98th percentile ranging between 5.6  $\mu$ g/m3 to 7.1  $\mu$ g/m3. The minimum and maximum level of NO2 recorded within the study area was in the range of was 7.6  $\mu$ g/m3 to 17.3  $\mu$ g/m3 with the 98th percentile ranging between 12.0  $\mu$ g/m3 to 16.7  $\mu$ g/m3. The results thus obtained indicate that the concentrations of PM10, PM2.5, SO2 and NO2 in the Ambient Air are well within the National Ambient Air Quality (NAAQ) standards for Industrial, Residential, Rural and other areas.

#### **Water Quality**

The water quality in the impact zone was assessed through physico-chemical and Microbiological analysis of ground water samples. The results have been compared with the



#### **EXECUTIVE SUMMARY**

drinking water quality standards specified in IS: 10500. It was observed that all the physicochemical parameters and heavy metals from ground water samples are below stipulated limits for drinking water standards.

☐ The pH limit fixed for drinking water samples as per IS-10500 Standards is 6.5 to 8.5 beyond
this range the water will affect the mucus membrane or water supply system. During the study
period, the pH was varying for ground waters from 7.46 to 7.82 and the surface waters are 7.12
to 7.53. The pH values for all the samples collected in the study area during study period were
found to be within the limits.

☐ The desirable limit for total dissolved solids as per IS-10500 Standards is 500 mg/l whereas the
permissible limits in absence of alternate source is 2000 mg/l, beyond this palatability decreases
and may cause gastro intestinal irritation. In ground water samples collected from the study area,
the total dissolved solids are varying from 243 mg/l to 275 mg/l. The TDS of the samples were
above the desirable limit but within the permissible limit of 2000 mg/l.

□ The desirable limit for chlorides is 250 mg/l as per IS-10500 Standards whereas, permissible limit of the same is 1000 mg/l beyond this limit taste, corrosion and palatability are affected. The chloride level in the surface water samples collected in the study area were ranging from 8 mg/l to a maximum of 20 mg/l, in ground water samples 12 mg/l to 27 mg/l. The chloride samples are within the desirable limits.

□ The desirable limit as per IS-10500 Standards for hardness is 200 mg/l whereas the permissible limit for the same is 600 mg/l beyond this limit encrustation in water supply structure and adverse effects on domestic use will be observed. In the ground water samples collected from the study area, the hardness is varying from 149 mg/l to 214 mg/l.

□ Fluoride is the other important parameter, which has the desirable limit of 1 mg/l and permissible limit of 1.5 mg/l. however the optimum content of fluoride in the drinking water is 0.6 to 1.5 mg/l. If fluoride content is less than 0.6 mg/l it causes dental carries, above 1.5 mg/l causes flurosis. In the ground water samples of study area the fluoride value were in the range of 0.2 mg/l to 0.5 mg/l. In surface water 0.3 mg/l to 0.5 mg/l.

Overall all the samples collected from the study area were found to be fit for consumption, Most of ground water samples are well within the permissible limits, as per IS-10500. Most of the heavy metals in all samples are below detectable limits.

#### **Noise Levels**

The noise level monitoring results of March 19 to May 19. The ambient noise level in study area during the day time varies from 45.45 to 40.26 dB (A) during day time and 41.85 to 35.66 dB (A) during night which is within the specified limits of CPCB.



SOAPSTONE MINE (Area-4.195 ha.)
M/s Jai Mata Di Mines
Village – Dayali Kuroli, Tehsil-Dugnakuri & District-Bageshwar
Ecological Environment

**EXECUTIVE SUMMARY** 

Based on the field studies and review of published literature, it is observed that there are two Schedules-I species present in the study area of the mine lease area i.e. Indian Leopard and Asiatic Black Bear. There are no wildlife sanctuaries and National Parks within the study area of 10-km radius.

#### ANTICIPATED ENVIRONMENTAL IMPACTS

#### **Impact on Air Quality**

Soapstone mine where PM10 and PM2.5 will be the main pollutants generated in mining activities. The emissions of Sulphur dioxide (SO2), Nitrogen Oxide (NO2) contributed by diesel operated equipment and vehicles movement were considered marginal as branded make and vehicles with PUC certificate will be operated only. Fugitive dust and particulates are major pollutants occurred in the mining activities. Fugitive emissions will be settled by 70- 80% by use of multiple water sprinklers. Prediction of impacts on air environment will be made with proposed production and net increase in PM10 and PM2.5 emissions at the proposed site and at the 10 km radius of study area due to mining activities.

Air pollution sources in the operating mine was classified into two categories

- i. Loading and unloading of mineral and OB, IB
- ii. Transportation on the haul road

#### **Impact on Water Resources Surface Water Resources**

The topography of the area will not be largely changed in view of the proposed concurrent reclamation. During the mining activity period, there is a possibility of mixing of freshly disturbed material with the rain water. To take care of such happenings, retaining walls have been provided along the backfilled pits and along the soil and interburden dumps.

#### **Groundwater Resources**

The water table in hills is usually very deep and does not have any relevance with mining activities. However, concurrent restoration to original topography will not be disturbing the percolating water.

#### **Impact on Water Quality**

The impact on water quality will be confined to increased suspended solids during rain. The dumps will be secured with toe walls and rainy water will not carry significant suspended material.



SOAPSTONE MINE (Area-4.195 ha.)
M/s Jai Mata Di Mines
Village – Dayali Kuroli, Tehsil-Dugnakuri & District-Bageshwar
Impact on Noise Levels and Ground Vibrations

**EXECUTIVE SUMMARY** 

With the mining operations, due to the deployment of machinery, operation for mine development, excavation and transportation of soapstone, it is imperative that noise levels would increase. It is also observed that these incremental noise levels will not significantly affect the existing ambient noise levels.

#### **Impact on Soil**

The environmental impacts of the mining activities on topsoil are based on the quantity of removal of topsoil and its dumping. In the present project as it is proposed to temporarily store the topsoil and use it for plantation schemes, no impact of dozing of topsoil is envisaged.

The soil erosion from overburden and interburden dumps is not envisaged in the present project, as sufficient measures as detailed in the EMP would be undertaken.

#### **Impact on Flora and Fauna**

There is no forest area in the core zone area of the lease. As the mining activity is restricted to core zone, no significant impact on the flora of the buffer zone due to the proposed mining of Soapstone is anticipated.

The incremental dust generations due to the mining operations, at the boundary of the mine lease are insignificant and it is also expected that with the adoption of mitigatory measures as suggested in EMP, the impact due to operation of the mine will be minimal on the terrestrial ecosystem and also on the adjacent forest area.

The impact on the fauna of the buffer zone due to the mining activity will be marginal. The proposed progressive plantation over a period of time will reduce the impact, if any, on the fauna.

#### **Impact on Land Use Pattern**

The proposed opencast mine will result in change the land use pattern of the ML area. The land degradation is expected during mining activities like excavation, overburden dumping, soil extraction etc. Land requirement for the project has been assessed considering functional needs.

#### **Impact on Socio - Economic Aspects**

The mine area does not cover any habitation. Hence the mining activity does not involve any displacement of human settlement. No public buildings, places, monuments etc exist within



Village – Dayali Kuroli, Tehsil-Dugnakuri & District-Bageshwar

**EXECUTIVE SUMMARY** 

the lease area or in the vicinity. The mining operation will not disturb/ relocate any village or need resettlement. Thus no adverse impact is anticipated.

The impact of mining activity in the area is positive on the socio-economic environment of the region. The proposed Soapstone Mine will be providing employment to local population and it will be give preference to the local people whenever there is requirement of man power

#### ENVIRONMENTAL MANAGEMENT PLAN

The summary of environmental mitigation measures are given in below table:

**Table: Proposed Environmental Mitigation Measures** 

Impact Predicted	Suggestive measure		
Disturbance of free movement / living of wild fauna	Awareness camps will be conducted for labours to make them aware about sensitivity/importance of forest life.		
	No tract or new road for movement of labours or vehicles be laid in reserve forest area, this will prevent forest fragmentation, encroachment and human – animal encounter.		
	• Care will be taken that noise produced during vehicles movement for carrying ore materials are within the permissible noise level. Higher noise level in the forest area will lead to restless and failure in detection of calls of mates and young ones.		
	• Care will be taken that no hunting of animals carried out by labours.		
	• If wild animals are noticed crossing the core zone, it will not be disturbed at all.		
	• Labours will not be allowed to discards food, plastic etc., which can attract animals near the core site.		
	Only low polluting vehicle will be allowed for carrying ore materials. All vehicles allowed in the project site area will have to provide pollution under control certificate at the end of three months.		
	No honk will be allowed in the forest area, noise level will be within permissible limit (silent zone-50dB will be within permissible limit (silent zone-50dB).		



,		
Village – Davali Kuroli.	Tehsil-Dugnakuri &	District-Bageshwar

	during day time) as per noise pollution (regulation and control), rules, 2000, CPCB norms.
Harvesting of forest flora	No tree cutting, chopping, lumbering, uprooting of shrubs and herbs should be allowed.
	• No pilling of ore material should in the reserve forest area.
	• Collections of economically important plants will be fully restricted.

#### **ANALYSIS OF ALTERNATIVES**

The Soapstone has been identified based on the result of geological investigations and exploration carried out by the Geological Survey of India (GSI). The mining projects are site specific as such alternate sites were not considered.

The mine is operated by opencast cum semi-mechanized method of mining. No other alternative technologies can be used because of the hard nature of the ore. Proposed mine is using eco-friendly measures to minimize the impact of mining on the surrounding environment.

#### ENVIRONMENTAL MONITORING PROGRAM

Attributes	Samp	ling	Measurement	<b>Test Procedure</b>
	Network	Frequency	Method	
	1	A. Air Enviro	onment	
Meteorological	Minimum 1 site	Regularly in	Mechanical/automatic	
· Wind	in the project	one	weather station	
direction	impact area	season by		-
Relative		Weather		
humidity		Monitoring		
Rainfall		Station		
Pollutants	7 locations in	Once in a	Gravimetric method	-
$PM_{10}$	the project	season.	Gravimetric method	-
$SO_2$	impact area		EPA Modified West	Absorption in
	(Minimum 2		& Geake method	Potassium Tetra
	locations in			Chloromercurate
	upwind side, 2			followed by
	sites in			Colorimetric
	downwind side			estimation using
	/ impact			P-Rosaniline



age – Dayali Kuroli, 1	1	District-Bageshwa	ar	EXECUTIVE SUN
	zone and 1 in			hydrochlorid
	core zone)			and
				Formaldehyd
				(IS:
				5182 Part - II
$NO_2$			Arsenite modified	Absorption in a
			Jacob & Hochheiser	NaOH and the
				estimated
				colorimetrical
				with
				sulphanilamic
				and N (I-
				Nepthyle)
				Ethylene diam
				Dihydrochlori
				and Hydroge
				Peroxide
				(CPCB Metho
	В	. Water Envi	ronment	
pH, Turbidity,	Set of grab	Diurnal and	As per IS 10500	Samples for
Colour, Odour,	samples	Season wise		water
Taste,	during pre			quality should
TDS, Total	and post-			be
Hardness,	monsoon			collected and
Calcium	for			analyzed
hardness,	ground and			as per :
Magnesium	surface			IS: 2488 (Part
hardness,	Water in the			1-5)
Chloride,	vicinity.			methods for
Fluoride,				sampling
Sulphate,				and testing of
Nitrates,				Industrial
Alkalinity,				effluents



s Jai Mata Di Mines				
age – Dayali Kuroli,	Tehsil-Dugnakuri & I	District-Bageshwa	ar '	EXECUTIVE SUMM
Iron, Copper,				Standard
Manganese,				methods for
Mercury,				examination of
Cadmium,				water
Selenium,				and wastewater
Arsenic,				analysis
Cyanide, Lead,				published by
Zinc,				American Public
Chromium,				Health
Aluminum,				Association.
Boron,				
· · · ·				
		C. Nois	- 1	
Noise levels at	Mine	Quarterly /	As per CPCB norms	As per CPCB
Day & night	Boundary,	Half		norms
time -	High noise	yearly		
Leq dB (A)	generating			
	areas within			
	the lease			
		D. Soil		
pH, Bulk	3 locations	Yearly/half	As per USDA	As per USDA
Density, Soil	in the project	yearly	Method	Method
texture,	impact area			
Nitrogen,	•			
Available				
Phosphorus,				
Potassium,				
Calcium,				
Magnesium,				
wiagnesium,				
Sodium,				
Electrical				
Conductivity,				
Organic Matter,				
	i			



Village – Dayali Kuroli, Tehsil-Dugnakuri & District-Bageshwar

**EXECUTIVE SUMMARY** 

niage Dayan Karon, Tensii Dagnakari & District Dagesiiwai					<u> </u>	
	E. Socioeconomic					
Demographic	Socioeconomic	Minimum	Primary data	Secondary	data	
structure	survey is based	for two	collection through	From censu	IS	
· Infrastructure	on	phases of the	Questionnaire	records,		
resource base	proportionate,	project		statistical	hard	
Economic	stratified and			books,	topo	
resource base	random			sheets, heal	th	
Health status:	sampling			Records	and	
Morbidity	method			relevant off	icial	
pattern				records ava	ilable	
Cultural and				with Govt.		
Aesthetic				agencies		
attributes						
Education						

#### **COST ESTIMATES**

The details of the cost to for the Environmental Management plan for 5 years, the budget for Corporate Environmental Responsibility (CER) (per year) and year wise allocation of funds for the various activities proposed to be taken up under CSR programme has been given in below Table.

S. No.	Activities	<b>Allocation of Fund</b>
		(Rs. Lacs)
1	Health Camps	1.0
2	Up gradation of toilets of government school in nearby	1.5
	villages	
3	Distribution of Books and Notebooks among meritorious girl	0.3
	child belonging to Scheduled Caste and Scheduled Tribe	
	population.	
4	Repair and Painting of School Building in the project village	1.0
Total		3.8



#### **Budget for Environmental protection**

S.No.	Measures	Capital Cost (In Rs.) (1st Year)	Recurring Cost (In Rs.) (for Subsequent Years)
1	Pollution Control		
	Dust Suppression	1,00,000	1,00,000
2	Pollution Monitoring		
	i) Air pollution	1,00,000	1,00,000
	ii) Water pollution	60,000	60,000
	iii) Soil Pollution	40,000	40,000
	iv) Noise Pollution	20,000	20,000
3	Plantation/ Green belt	2,65,125	5,65,125
4	Reclamation of mined out		11,75,760
	area		
5	Occupational Health	1,00,000	50,000
Total		6,85,125	21,14,905

#### **ADDITIONAL STUDIES**

#### Risk Assessment and Disaster Management Plan

The complete mining operation will be carried out under the management control and direction of a qualified mine manager holding Mines Manager's Certificate of Competency. Moreover, mining staff will be sent to refresher courses from time to time to keep them updated.

#### **Disaster Management Plan**

Emergency preparedness is an important aspect in the planning of Disaster Management. Personnel would be trained suitably and prepared mentally and physically in emergency response through carefully planned, simulated procedures. Similarly, the key personnel and essential personnel shall be trained in the operations.

#### **PUBLIC CONSULTATION**

#### **Public Hearing**

In consonance with the EIA notification dated 14th September 2006, vide section 1 (a) related to Public Hearing, the draft EIA/EMP report shall be submitted to the Uttarakhand Environment Protection & Pollution Control Board (UEPPCB) for public hearing



#### PROJECT BENEFITS

The impact on the civic amenities will be substantial after the commencement of mining activities. Medical facilities will be provided in the form of first-aid facility at the mine. These medical facilities will also be available to local people in the surrounding in case of emergencies.

- •Generation of employment and improved standard of living;
- •Increased revenue to the State by way of royalty, taxes and duties; and
- •Superior communication and transport facilities etc.

The employment of local people in primary and secondary sectors of project will upgrade the prosperity of the region.

#### **CONCLUSIONS**

- •The mining operations will meet the compliance requirements of MoEF&CC;
- •Community impacts will be beneficial, as the project will generate significant economic benefits for the region;
- •Adoption of Best Available Technology and Best Management Practices with more environmental friendly process; and
- •With the effective implementation of the Environment Management Plan (EMP) during the mining activities, the proposed project can proceed without any significant negative impact on environment.



### कायकारी सारांश

## रिपोट का उद्देश्य

पयावरणीय प्रभाव आकलन (EIA) एक निणय लेने का उपकरण है. जो प्राधिकरणों के हाथों म है. जो एक परियोजना के बारे म तथ्यात्मक स्थिति को सामने लाता है जो उन्हें प्रस्तावित परियोजनाओं के लिए उचित निष्कष पर पहुंचने म सक्षम बनाता है, अगर वे पयावरण की दृष्टि से ध्वनि को बनाए रखते हूं, और अस्वीकार करते हं यदि समग्र प्रभाव पाया जाता है। EIA निणय लेने से पहले एक परियोजना के पयावरणीय. सामाजिक और आथिक प्रभावों की सीमा की पहचान करता है। ईआईए पयावरणीय मापदंडों की मौजूदा स्थितियों के ऊपर और ऊपर प्रस्तावित परियोजना के लाभकारी और प्रतिकृल दोनों प्रभावों को व्यवस्थित रूप से जांचता है और यह सुनिश्चित करता है कि परियोजना के डिजाइनिंग चरण के दौरान इन प्रभावों को ध्यान म रखा जाए और संयुक्त प्रभावों के मुल्यों को कभी भी अधिक और बने रहने की अनुमति नहीं है। वैधानिक मानदंडों के भीतर। प्रयावरण और वन मंत्रालय द्वारा सतत विकास के लिए इस प्रक्रिया की परिकल्पना और सेट की गई है और अंतिम निणय केवल तब लिया जाता है, जब जिन लोगों के लिए यह मायने रखता है, उन्हें परियोजना की मुख्य विशेषताओं के बारे म बताया जाता है, जिनकी परिकल्पना की गई है। जिला अधिकारियों की अध्यक्षता म एक व्यापक रूप से विज्ञापित जन सुनवाई कायक्रम म उनकी राय मांगी गई है ताकि जनता भी बिना किसी पक्ष और भय के अपनी राय स्वतंत्र रूप से व्यक्त कर सके। पयावरणीय प्रभाव आकलन रिपोट SEIAA से प्राप्त संदभ (TOR) की शर्तों का पालन करने के लिए तैयार है, MOEF की EIA अधिसूचना के तहत उत्तराखंड, 19-8-2006 दिनांक, और इसके बाद के संशोधन और Moef, खनिज के खनन के लिए EIA मागदशन मैनुअल। भारत म्, 4.195 हेक्टेयर को मापने वाले लागु खनन पट्टे क्षेत्र म सोपस्टोन के खनन के लिए पयावरणीय मंजूरी की मांग की गई। प्रस्तावित परियोजना EIA अधिसूचना 2006 के अनुसार श्रेणी "बी 2" के अंतगत आती है, इसके संशोधन 2009, 2011, 2012 और 2016 में पयावरण और वन मंत्रालय, नई दिल्ली के हं, लेकिन NGT के हालिया आदेश के कारण यह बी 1 श्रेणी के अंतगत आता है।

## परियोजना की पहचान और परियोजना प्रस्तावक

मैसस जय माता दी माइंस की प्रस्तावित परियोजना सोपस्टोन के लिए है, जो गांव - दयाली कुरौली, तहसील-दुगनाकुरी, जिला- बागेश्वर, राज्य-उत्तराखंड के पास 4.195 हेक्टेयर क्षेत्र को कवर करती है। LOI को मैसस जय माता दी माइंस के पत्र संख्या 163 / VII-1/2018/01 सोपस्टोन / 16 दिनांक 16.3.2018 के पक्ष म अनुलग्नक 1के साथ संलग्न किया गया है।

सोपस्टोन जीवन और वाणिज्यिक व्यापार के सभी पहलुओं म इसके उपयोग पाता है। सोपस्टोन के विभिन्न उद्योगों म व्यापक अनुप्रयोग हं। सोपस्टोन या टॉल्क के लिए कुछ उपयोग कागज, कपड़ा, सौंदय प्रसाधन, पट, चीनी मिट्टी की चीज़, डिटजंट, पशु चारा, कीटनाशक, प्लास्टिक और विभिन्न सुखाने पाउडर हं। सोपस्टोन, जिसे टैल्क या टैल्कम पाउडर के रूप म भी जाना जाता है, एक खनिज है जो स्वाभाविक रूप से प्रकृति म पाया जाता है। टॉल्क या टैल्कम पाउडर का रासायनिक नाम हाइडेटेड मैग्नीशियम



SOAPSTONE MINE (Area-4.195 ha.) M/s Jai Mata Di Mines Village- Dayali Kuroli, Tehsil Dugnakuri, District-Bageshwar, Uttarakhand सिलिकेट है। उत्तराखंड म भारत के सोपस्टोन उत्पादन का 29% हिस्सा है।

सबसे अधिक उत्पादन 19000 टन / वर्ष है।

क्र	i	त्प
1.	प्रथम वष	17000
2.	द्वितीय वष	19000
3.	तृतीय वष	19000
4.	चतुथ वष	18000
5.	पंचम वष	18000
		91000

प्रस्तावित खनन परियोजना को श्रेणी बी 1 परियोजना के रूप म वर्गीकृत किया गया है।

#### प्रस्तावक

मैससं जय माता दी माइंस ग्राम - दयाली कुरौली, तहसील- दुगनाकुरी, जिला- बागेश्वर, उत्तराखंड।

**f र प्र संक्षिप्त** परियोजना का संक्षिप्त विवरण नीचे दी गई तालिका म विणत है:

<u> : f</u>

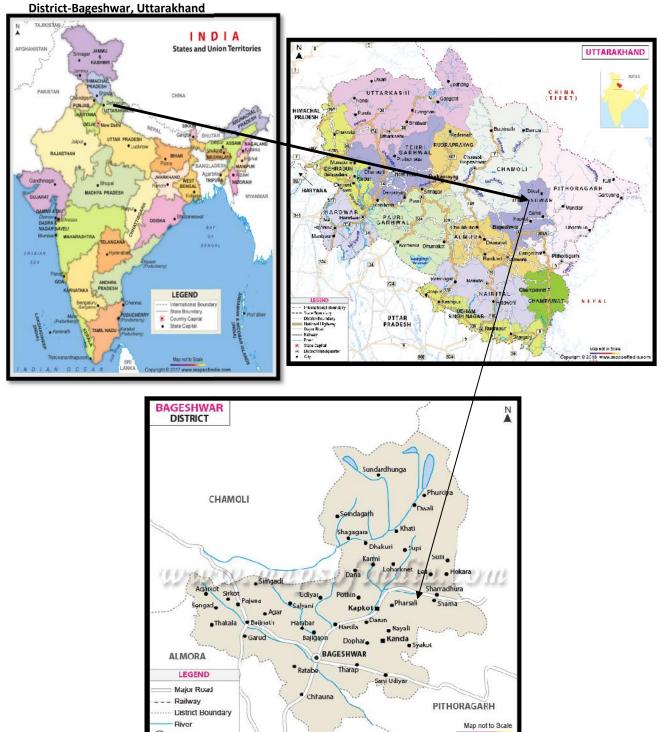
क्र ख	य ब्यं	
	₹	
1.	र्पारयोजना का नाम	मैसस जय माता दी माइंस
		सोपस्टोन की खान परियोजना
2.	₹	
а	गाँव	दयाली कुरोली
b	तहसील	दुगनाकुरी
С	जिला	बागेश्वर
d	राज्य	उत्तराखंड
3	पट्टा क्षेत्र कोआडिंनेट	अक्षांश: 29° 54' 11.09" to 29° 54' 15.70" N
		देशान्तर: 79° 58' 16.74" to 79° 58' 28.23" E



District-B	ageshwar, Uttarakhand	
4	लीज की अवधि	25 साल
5	परियोजना की लागत	रुपये 38 लाख
6	श्रम शक्ति की आवश्यकता	51नग
7	पानी की आवश्यकता और स्रोत	3.76 केएलडी लगभग। पीने और धूल के दमन
		के लिए / वृक्षारोपण और
		स्रोत: निकटवर्ती गाँव और प्राकृतिक झरने
	सि	
8	ऊंचाई (आर एल)	क्षेत्र म पाए जाने वाले उच्चतम और निम्नतम
		स्तर आरएल के हं
		क्रमशः 1868.6 मीटर और 1775.8 मीटर
		आरएल।
9	निकटतम राष्ट्रीय राजमाग	एसएच- ३७: बालीघाट-धमगढ़ रोड; 1 किमी
	/ राज्य राजमाग	दक्षिण पश्चिम
10	निकटतम रेलवे स्टेशन	काठगोदाम; 82 किमी दक्षिण पश्चिम (हवाई)
11	निकटतम हवाई अड्डा	पंतनगर; 109 किमी दक्षिण पश्चिम (हवाई)
12	पारिस्थितिक संवेदी	जिम कॉबट नेशनल पाकं; 97 किमी दक्षिण
	क्षेत्र (वन्यजीव अभयारण्य)	पश्चिम (हवाई)
13	संरक्षित / अनुमानित वन	जिम कॉबट नेशनल पाक; 97 किमी दक्षिण
		पश्चिम (हवाई)
14	निकटतम कस्बा / शहर	गाँव: कुरोली- 1.0 किलोमीटर
		कस्बा: बागेश्वर - 45 किलोमीटर
15	निकटतम नदी	सरयू नदी - 8.10 किलोमीटर NNW
16	भूकंपीय क्षेत्र	क्षेत्र - V

#### **Executive Summary**

SOAPSTONE MINE (Area-4.195 ha.) M/s Jai Mata Di Mines Village- Dayali Kuroli, Tehsil Dugnakuri,



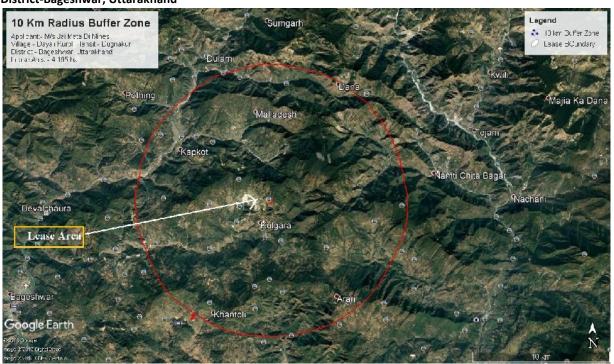
Copyright @ 2013 www.mapsofindia.com (Updated on 21st January 2013)

₹



District HQ

Cther Town



10 Km ध्य क्षेत्र

## f क्षेत्र f

खनन योजना को भूतत्व एवं खनिकमं इकाई द्वारा पत्र क्रमांक 1248 मुख्य खनिज / मा० प्लान -135 / भू०खनि० इ०/ 2018-19 दिनांक 29.08.2018 द्वारा अनुमोदित किया गया है।

कोर क्षेत्र या एमएल क्षेत्र के 10 किमी के दायरे मं कोई राष्ट्रीय उद्यान, वन्यजीव अभयारण्य और राष्ट्रीय स्मारक नहीं है।

वहाँ कानून की अदालत मं इस परियोजना के खिलाफ कोई कानूनी मुद्दा नहीं है।

#### त्प

खनन को 6 मीटर ऊँची बच बनाकर व्यवस्थित ओपनकास्ट तरीके से अध-मशीनीकृत तरीके से किया जाएगा। हालाँकि, चौड़ाई और ऊँचाई म मामूली भिन्नता हो सकती है जो पट्टेदार को जारी रहेगी। शीष मिट्टी और इंटरबड़न को जेसीबी मशीन, डोजर, फावड़ियों, पिकैक्स, कुदाल और मुकुट की मदद से खुरच कर अलग किया जाएगा और काम करने वाले गड्ढे के पास स्थित डंप याड म अलग से ढेर किया जाएगा। अलग-अलग काम करने वाली बचों, शीष मिट्टी को हटाने और इंटरबड़न के लिए सड़क / टैक के निमाण से विकासात्मक काय किया जाएगा। मिट्टी को थैलियों म भरा जाएगा, खच्चरों पर लोड किया जाएगा और स्टॉकयाड म उतार दिया जाएगा।

खनन तीन गड्ढों मं किया जाएगा और 3 मीटर ऊंचाई और 3 मीटर चौड़ाई वाले बच बनाकर काफी व्यवस्थित मैरिनर म खुला कच्चा अध-मशीनीकृत तरीका होगा। 45 समग्र गड्ढे ढलान के साथ बच का चेहरा ढलान 60 - 65 होगा। मिट्टी की औसत मोटाई 0.7 मीटर से 1.2 मीटर तक मानी गई है और इसे अलग से ढेर किया जाएगा। खनन के सभी कार्यों को जेसीबी के साथ-साथ पारंपिरक मैनुअल का मतलब है कि क्राउबर, हुकुम और छेनी आदि का उपयोग करके और साथ ही उत्खनन का उपयोग करके किया जाएगा। उत्पादन एमएल क्षेत्र की खदान मं प्रस्तावित किया गया है। कोई गहरी डिलिंग और ब्लास्टिंग प्रस्तावित नहीं है।

## प्रप्ति प्र

ओपनकास्ट खनन गतिविधियाँ पट्टे के क्षेत्र के परिदृश्य को बदल सकती हं और आसपास के क्षेत्रों की सतह सुविधाओं म कुछ गड़बड़ी पैदा कर सकती हं। 7.5 मीटर सुरक्षा अवरोध छोड़ने के बाद खनन किया जाएगा।

जहां भी संभव हो, जिला प्रशासन / स्थानीय प्राधिकरण के परामशं से वृक्षारोपण विकसित किया जाएगा।

## प्र ग्रं प्रस्तः

खनन उच्च स्तर से शुरू होगा और निचले स्तरों की ओर बढ़ेगा। आंतरायिक बैकफ़िलिंग उच्च स्तरों से शुरू होगी और बाद म कम ऊंचाई की ओर अग्रसर होगी तािक सीढ़ीदार कृषि क्षेत्र इस तरह से काय कर कि मूल भूमि का उपयोग बहाल हो जाए। एक बार अंतिम बच बनने और अंतिम आधिक गहराई तक गड्ढे पहुँचने के बाद अंतिम बैकफ़िलिंग शुरू कर दी जाएगी। खनिज की सभी वसूली बिक्री योग्य ग्रेड की होगी।

स्थानीय डीएफओ / कृषि विभाग के परामशं से एमएलएम, बैकफिल्ड और रिक्लेड एरिया, जल निकाय, सड़कों आदि के आसपास देशी प्रजातियों को लगाकर खनन पट्टे क्षेत्र की सीमाओं के साथ 7.5 मीटर बाधा क्षेत्र म वृक्षारोपण किया जाएगा।

#### स्वरू

वतमान मं (पूव खनन), खदान के अंतगत आने वाली भूमि गैर-वन भूमि है।

## स्थिति

## र्ट्ट त्त

क्षेत्र की वतमान मिट्टी की गुणवत्ता का आकलन करने के लिए और उसके बाद खदान के पट्टे क्षेत्र के आसपास पांच मिट्टी के नमूने एकत्र किए गए थे। मिट्टी की भौतिक विशेषताओं को विशिष्ट मापदंडों अथात थोक घनत्व, छिद्र, जल धारण क्षमता, पीएच, विद्युत चालकता और बनावट के माध्यम से चित्रित किया गया था। मृदा पीएच पोषक तत्वों की उपलब्धता म महत्वपूण भूमिका निभाता है। मिट्टी माइक्रोबियल गतिविधि और साथ ही धातु आयनों की घुलनशीलता भी पीएच पर निभर है। अध्ययन क्षेत्र म, मिट्टी के



**SOAPSTONE MINE (Area-4.195 ha.)** 

M/s Jai Mata Di Mines

Village- Dayali Kuroli, Tehsil Dugnakuri,

District-Bageshwar, Uttarakhand

पीएच म भिन्नता थोड़ी बुनियादी (7.42 से 7.69) पाई गई। विद्युत चालकता (ईसी) मिट्टी म घुलनशील लवण और आयनिक गतिविधि का एक उपाय है। एकत्र मिट्टी के नमूनों म चालकता 268-431 µ mhos / सेमी से लेकर है।

कम थोक घनत्व वाले मुदा म अनुकूल भौतिक स्थिति होती है, जहां उच्च थोक घनत्व वाले लोग कृषि फसलों के लिए खराब भौतिक स्थिति प्रदर्शित करते ह।

परिणामों के आधार पर, यह स्पष्ट

सम्बन्धित र 2019 31 2019

> प्र त्व

र्प्र f £ 2019 त्त (AAQM) ध्य क्षेत्र स्त 41.7.1 10 न्यू  $62.8.8 \mu g / m3$ 58.2 μg / m3  $61.4 \mu g /$ 98 **牙** m3 ध्य 2.5 न्यू स्त 16.2 µg / m3 98 28.2 μg / m3 प्र 23.2 μg / m3 27.7 μg / m3 ध्य क्षेत्र SO<sub>2</sub> न्यू **द्र** 5.5 8.4 ofg / m3  $5.6 \mu g / m3$   $7.1 \mu g / m3$ ध्य क्षेत्र प्र NO2 न्यू स्त 7.6 mg / m<sup>3</sup> 17.3.3g / m3 , 98 प्र 12.0 /g / प्रप्त f 16.7 μg / m3 प्र PM10, PM2.5, SO<sup>2</sup>  $NO^2$ द्र द्य न्य क्षेत्रों च्छ त्त (NAAQ)

त्त

श्ले क्षेत्र क्र IS: 10500 त्त ष्ट त्त

f

-10500 6.5 8.5 , ल्ले प्र Я ध्य 7.12 7.46 7.82 न्न 7.53 क्षेत्र ध्य ध्य

-10500

500 mg / I

```
Executive Summary
SOAPSTONE MINE (Area-4.195 ha.)
M/s Jai Mata Di Mines
Village- Dayali Kuroli, Tehsil Dugnakuri,
District-Bageshwar, Uttarakhand
                ल्पि
                                                         2000 mg / l ,
          गैस्ट्रो
                                                    क्षेत्र
                   त्र
                                            ध्य
                                                              त्र
                                                           ন্ন
                                        ग्र
     243
               ग्र
                   /
                              275
                      2000
                                  ग्र
     IS-10500
                                     क्ल
                                                                   250 mg / l ,
           1000 mg / l ,
                                                  स्व
                                                           क्ष
                                                                              Я
         त्रे
                                          क्ल
                                                          स्त 8 mg / l
                                                                                                20 mg / I,
                       <sup>1</sup>12 mg / l 27 mg / l
                                                            বল
     IS-10500
                                                                       200 mg / I ,
                                                                                            प्र
                                                                                                      Я
                                  600 mg / I
                            क्षेत्र
                      ध्य
                                       त्र
                                                                                 149 mg / I
                                                                                                 214 mg /
              ন্ন
     फ्ल
                  न्य
                                                                     1 mg / I
                         त्व
                                                                                                    1.5 mg
                                                                 र्म्र 0.6 1.5 mg/l
                                      फ्ल
     / [
                                                      ष्ठ
                                                                                                  फ्ल
                                                                  ग्र
           习 0.6
                         ग्र
                                                        1.5
                                                                      /
                        क्षेत्र
                  ध्य
                                                फ्ल
                                                                    0.2 mg / I 0.5 mg / I
                        0.3
                              ग्र
                                            .5
                                                 ग्र /
                         क्षेत्र
                  ध्य
                                    त्र
                                                                   र्च्छ
                  -10500
                           ग्य
 ध्व
           स्त
        19
                    19
                                                                                           क्षेत्र
                                                                                                   f
                                ध्व स्त
                                                                                    ध्य
 ध्व
                               45.45
                                         40.26 dB (A)
                                                                                             35.66 dB (A)
          स्त
                                                                                   41.85
        न्न
                               CPCB
                                               ष्ट
                                                                                                          ट्टे
        प्र
                       त्य
                              क्षेत्र ध्य
                                                     क्ष
 क्षेत्र
                                         ब्लै
                                                                   क्षेत्र
                                                           ध्य
                                                                                           Я
                                                                               ड्यू
       ध्य
                                                    न्य
                                                                   ਹਪ
                                                                                     द्य
                10
      ક્ષ
                        प्र
                त्त
                        प्र
            स्ट
                                  PM10
                                                 PM2.5
                                                                                  त्पन्न
                                                                                         ख्य प्र
                                                                   ल्फ
                                                                                क्स
                                                                                          (SO<sub>2</sub>),
    क्स
                                                    रू
            (NO<sub>2</sub>)
                       उत्सजन
                                    ब्र
                                                                                            Я
                                                                                                     ਕ
```

**Executive Summary SOAPSTONE MINE (Area-4.195 ha.)** M/s Jai Mata Di Mines Village- Dayali Kuroli, Tehsil Dugnakuri, District-Bageshwar, Uttarakhand Я प्र 70- 80% उत्सजन क्षेत्र प्रस्त प्रस्त £ 10 10 2.5 द्ध द्धि प्रस्त त्प प्र Q. f श्रे स्र Ť प्र i) f ii) प्र ीं प्रत्य द्दे क्षेत्र प्रस्त £ f र्ग्र श्र रू प्र र्ट डु ल्ड ; श्य स्त हु पुनस्थापना, द्रे प्र £ त्त प्र f Ť त्त Я र्ग्र क्ष त्व ध्व स्त प्र स्ट f द्धि रू ध्व स्त f रू स्त स्त त्व प्र प्र र्ट Я स्त f £ स्ट त्र रू र्ट क्ष प्रस्त f प्र ल्प र्ट f f ल्प

**Executive Summary SOAPSTONE MINE (Area-4.195 ha.)** M/s Jai Mata Di Mines Village- Dayali Kuroli, Tehsil Dugnakuri, District-Bageshwar, Uttarakhand क्य स्प प्र क्षेत्र क्षेत्र स्ट Я स्प प्रस्त त्व કે ਹਪ f द्धि त्पन्न र्म्म व्य f₹ Ť क्षेत्र Я £ 3 प्र प्रस्त प्र क्ष Я स्वरू प्र f ट्ट क्षेत्र प्रस्त स्ट स्वरू स्वरू र्ट ख क्ष र्म्म f श्य त्म श्य हु प्र क्षेत्र £ ट्टे क्षेत्र , स्म £ , <del>7</del> प्र प्र प्र क्षेत्र क्षेत्र प्र त्म स्ट £ £ प्र प्रस्त क्ति श्य प्र न्यृ न्यृ : प्रस्त त्ते प्र व्य र / त्व क्त / रू रू



	• क्षे क्षेत्र
	3.
	<b>-</b>
	, क्र
	-
	•ध्य स्कर्प्र
	त्पन्न
	स्त
	क्षेत्रं च्य स्त
	पात्र प्य स्ता
	■ ध्य
	• ह
	, न्हें ल्वु
	, , ,
	tar the
	•
	न्त र
	; i
	• स्कर्ग
	Я
	िस क्षेत्र
	प्रदूषण नियंत्रण प्र त्र
	34
	• क्षेत्र
	, ध्वप्र (
	त्र ), , 2000 , स्त
	( क्षेत्र -50 dB
	( क्षेत्र
	-50 dB) CPCB
स्प	■
V-1	, , +91 ,
	-
	> > = = =
	• क्षे क्षेत्र स्कर्प

**Executive Summary** 

• रू त्व ग्र प्र

श्ले ल्प सवंक्षण ( ज्ञ ) द्व ज्ञ f f स्ट £ ल्पि र र्त्र स्क ल्पि न्य प्र प्रस्त प्र

क्र

	Г		T	1
				क्ष प्रक्रिया
	5	त्ते		
		A. :		
) ) क्षे आर्द्रता )	ि प्र क्षेत्र न्यू 1	स्टे द्व	त्रे /स्व स्टे	-
<b>प्र</b> PM <sub>10</sub>	ि प्र क्षेत्र ७ स	я	Gravimetric	-
	् न्यृ		Gravimetric	-
SO <sub>2</sub>	2 ₹ , 2 / प्र क्षेत्र 1 )		EPA ਭੁ Geake	क्लोरोमासंट -
	,			्रं क्लं ल्डि ( : 5182

District Dagesiiwai, Ottara	Kilalia			
				- II) :
$NO_2$			i	NaOH
				ल्पे ( - प ) ृं क्लं क्स ( )
	;	В. '	10 40500	_
स्व हि र्म्न क्ल एल क्ष , प्ल स्त , स्त , क्र स्त ,	- क्षेत्र	Я	IS 10500	त त त त प्र रू श्रे १ १ १ १ १ १ १ १ १ १ १ १ १ १ १ १ १ १ १
		C.		
	, च्य		СРСВ	СРСВ
स्त - Leq	त्पन्न			

**Executive Summary** 

dB (A)	क्षेत्र,			
( )	क्षेत्र			
	10.0			
	ट्ट	- <b>-</b>		
	•	D. <b>5</b>	I	
pH, ਕ, ਉ	_f я	/	USDA	USDA
, [	क्षेत्र ३ स			
ब्ध स्फ				
, ি ,				
र्म्न ,				
ı				
ı				
, क्ले				
	E.		i	
) जनसांख्यिकी		f	प्रश्न	ध्य
	सवक्षण		ध्य	f ;
J	ı	न्यृ	Я	ख्यि
	स्त	-	ग्र	पुस्तकं, ,
<b>j</b> :	यादच्छिक			स्व स्थ्य रि
	f			2.5 2 12 2
) स्व स्थ्य स्थितिः				ब्ध प्र
रुग्ण				f f
				1 1
) स्वृ				
- Factor				
) ধ্র				

	5	į.	प्र		1	ह
म्मे	(CER)	( <b>प्र</b>	)	क्र	प्रस्त	ন্ন

क्र	;	रु
ख्य		( <b>₹</b> . )
1.	स्व स्थ्य	1.0
2.	स्वृ र्च	1.5
3.		0.3

**Executive Summary** 

		<u>स्त</u>	पुस्तिकाओं	
4.	f	स्वृ	щ	1.0
				3.8

क्ष

	<b>3</b> .		
क्र		(₹ ')	<b>f</b> (रु )
ख्य		( <b>प्र</b>	( ** )
1.	प्र त्र		
	>	1,00,000	1,00,000
2.	प्र		
	i)	1,00,000	1,00,000
	ii) प्र	60,000	60,000
	iii) ਸ਼	40,000	40,000
	iv) ध्व प्र	20,000	20,000
3.	क्ष / ई	2,65,125	5,65,125
4.	क्षेत्र		11,79,780
5.	व्य स्वस्थ	1,00,000	50,000
		6,85,125	21,14,905

क्तिध्य f ल्य प्र ग्य प्र Я त्र ग्य प्र Я त्र f ग्य प्रशिक्षण द्य प्र त्व प्र क्त प्र क्रे क्ष प्र क्रे म्यु प्र ध्य f रू , प्र श्य Я क्ष 1() रू 14 2006

Cognizance Research India Pvt Ltd

**Executive Summary SOAPSTONE MINE (Area-4.195 ha.)** M/s Jai Mata Di Mines Village- Dayali Kuroli, Tehsil Dugnakuri, District-Bageshwar, Uttarakhand त्त क्ष प्र त्र ( ) प्रस्तु f पयाप्त Я fe त्स स्थिति Я प्र £ त्स रू त्स 30 स्त र्ल्ट , द्धि व्य ध्य ज्य स्व f क्षेत्रों र क्षेत्र समृद्धि प्र ध्य न्न निष्कष MoEF & CC श्य क्षेत्र , क्य Я त्व त्पन्न प्रक्रिया सर्वोत्तम ब्ध प्रौद्योगिकी सर्वोत्तम प्र प्र Я प्र न्व त्व

त्म

f

प्रस्त